
# MBZIRC Grand Challenge Winner NimbRo

Sebastian Houben, Marius Beul, Max Schwarz, Matthias Nieuwenhuisen and Sven Behnke

University of Bonn, Germany Autonomous Intelligent Systems







#### **Landing Copter DJI Matrice 100**

- Wide-angle (forward) and fisheye (down) cameras
- Magnetic feet
- Foot contact sensors
- Dual-core PC



universitätbonn

#### **Landing Pattern Detection**

- Far-range tilted camera for search mode
- Fast tracking mode with both cameras (2x 40 Hz)









#### **Landing Pattern Detection: Search Mode**

- Uses filtered copter height (barometer) and orientation (IMU)
- Compute regions with sufficient resolution








universität**bonn** 

## **Landing Pattern Detection: Tracking**

- Extract a small region around last detection in raw image
- Compensate lens distortion and compute homography only on this region



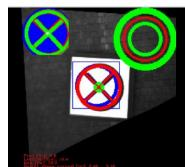


#### **Landing Pattern Detection**

- Use measure for symmetry of known size (due to known height) to detect a bright-dark-bright edge
- Detect circles and confirm detection with rectangular lines within
- Compute confidence of detection by overlaying with an artificial pattern and thresholding grayvalue image due to known quantile of dark pixels

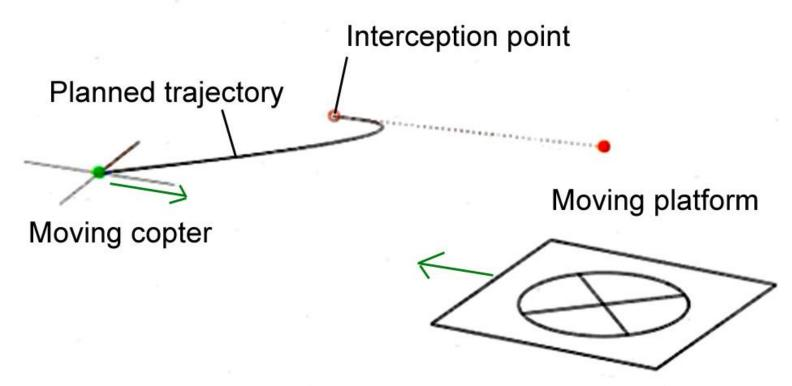






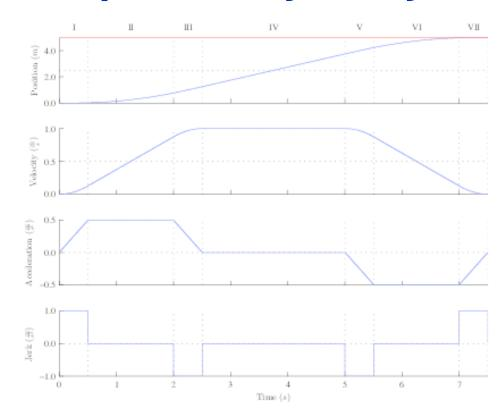


## **Time-optimal Interception Trajectory**




#### **Time-optimal Interception Trajectory**

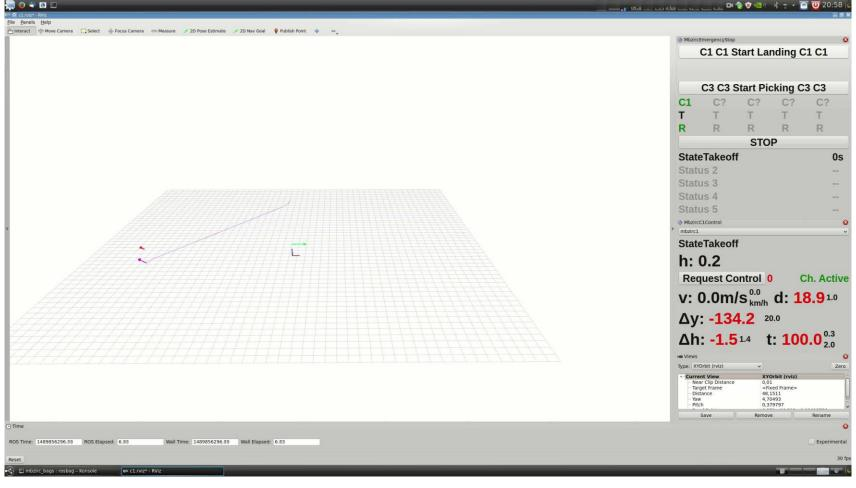
- Analytic solution
- Maximal inputs
- Speed, acceleration, jerk limits
- Seven intervals
- Computation of switching times



















#### Picking Copter DJI Matrice 100

- Wide-angle downward looking color camera
- Electromagnetic gripper
- Laser-distance sensor to ground
- Dual-core PC





#### Pickable Object and Drop-box Detection

- Probabilistic color segmentation
- RANSAC-like drop-box detection

Drop box Color segmentation Raw image

No Image

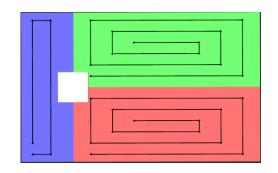


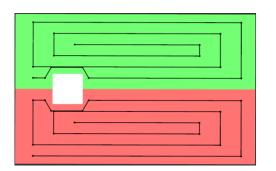




#### **Exploration and State Estimation**

- Separation of exploration patterns and picking zones
- Coordination only necessary at drop zone and at takeoff
- Laser-based barometer offset correction close to the ground
- Optional filtering of dynamic object movements with interception point prediction



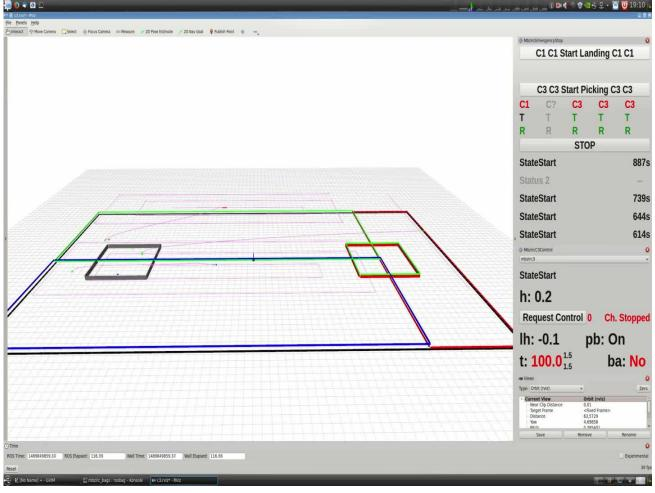





#### **Team Communication**

- In C3 coordination is essential for safe operation
- UDP communication unreliable
- No central control authority, every robot fuses information individually
- Fallback strategies, e.g., altitude separation, timeslotting
- Robust against communication failures











#### **Team NimbRo**

